

India Meteorological Department (Ministry of Earth Sciences)

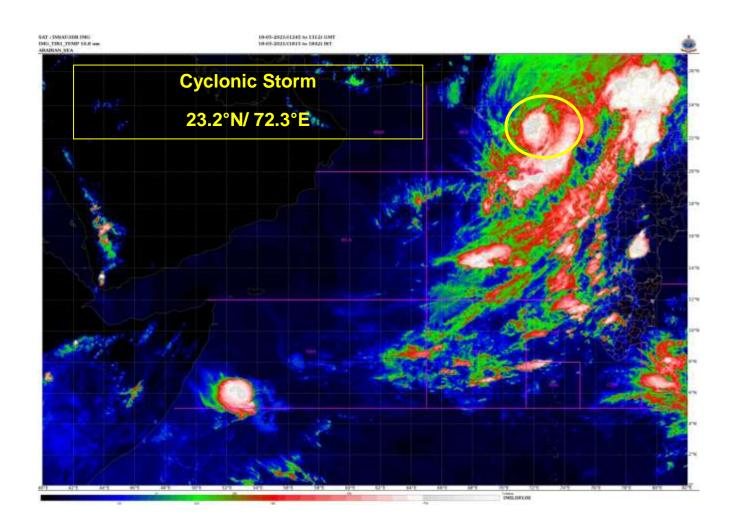
HOURLY UPDATE ON CYCLONIC STORM '**TAUKTAE**' OVER SAURASHTRA

BULLETIN NO. 33

DATE: 18-05-2021 TIME OF ISSUE: 1950 HRS IST

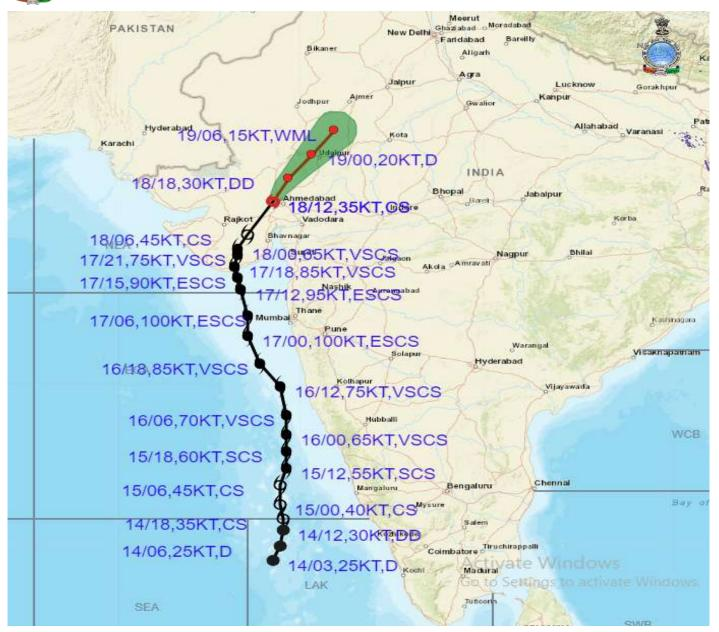
DATE (TIME (10T) 05	DAGED ON 40 OF 2004 (4000 HDQ 10T)
DATE/TIME (IST) OF OBSERVATION	BASED ON 18-05-2021 (1830 HRS IST)
LOCATION	THE CYCLONIC STORM 'TAUKTAE' LAY CENTRED AT 1830 HRS
LATITUDE/LONGITUDE	IST OF 18 TH MAY 2021 OVER SAURASHTRA, NEAR LAT. 23.2°N
	AND LONG. 72.3°E, ABOUT 40 KM WEST-NORTHWEST OF
	AHMEDABAD.
CURRENT INTENSITY	60-70 KMPH GUSTING TO 90 KMPH
NEAR CENTRE	
PAST MOVEMENT	MOVED NORTH-NORTHEASTWARDS WITH A SPEED OF 23
	KMPH DURING PAST 06 HOURS.
FORECAST MOVEMENT	IT WOULD FURTHER MOVE NORTH-NORTHEASTWARDS AND
AND INTENSITY	WEAKEN GRADUALLY INTO A DEEP DEPRESSION DURING
	NEXT 3 HOURS.
	LIGHT TO MODERATE RAINFALL AT MANY PLACES WITH
FORECAST RAINFALL	HEAVY TO VERY HEAVY FALLS AT ISOLATED PLACES OVER
	GUJARAT REGION AND ADJOINING SAURASHTRA ON 18 TH MAY.
FORECAST WIND SPEED	GALE WIND SPEED REACHING 60-70 KMPH GUSTING TO 80
(KMPH)	KMPH IS LIKELY TO PREVAIL OVER GULF OF KHAMBAT &
	ADJOINING NORTHEAST ARABIAN SEA DURING NEXT FEW
	HOURS. IT IS LIKELY TO REDUCE GRADUALLY THEREAFTER.
	GALE WINDS SPEED REACHING 60-70 KMPH GUSTING TO 80
	KMPH LIKELY TO PREVAIL OVER SURENDRANAGAR, RAJKOT,
	ANAND, AHMEDABAD: 45-55 KMPH GUSTING TO 65 KMPH OVER
	AMRELI, BHAVNAGAR, BOTAD, DIU, GIR SOMNATH, JUNAGARH,
	KHEDA, BHARUCH, JAMNAGAR, PORBANDAR & MORBI DURING
	NEXT FEW HOURS AND GRADUALLY DECREASE THEREAFTER.
	SQUALLY WIND SPEED REACHING 40-50 KMPH GUSTING TO 60
	KMPH LIKELY TO PREVAIL ALONG AND OFF DADRA, NAGAR
	HAVELI, DAMAN, VALSAD, NAVSARI, SURAT, DISTRICTS
	SQUALLY WIND SPEED REACHING 45-55 KMPH GUSTING TO 65
	KMPH IS LIKELY TO PREVAIL OVER SOUTH RAJASTHAN FROM
	THE EVENING OF 18 TH TILL 19 TH EARLY MORNING.

REALISED WEATHER	WIND REPORTED AT 1730 HOURS IST OF 18.05.2021: SURAT:		
	22 KMPH, BHAVNAGAR: 39 KMPH, AHEMADABAD: 51 KMPH AND		
	DEESA: 26 KMPH		
GUJARAT & DIU	RAINFALL IN CM (REPORTED DURING 0830 HOURS IST TO 1730		
	HOURS IST OF 18.05.2021): AHMEDABAD: 9, SURAT:4,		
	BHAVNAGAR:11, VADODARA:6, SURENDRANAGAR:2		





OBSERVED AND FORECAST TRACK ALONGWITH CONE OF UNCERTAINTY OF CYCLONIC STORM "TAUKTAE" OVER GUJARAT BASED ON 1200 UTC OF 18TH MAY, 2021



DATE/TIME IN UTC IST=UTC + 0530

L: LOW PRESSURE AREA

WML: WELL MARKED LOW PRESSURE AREA

D: DEPRESSION (17-27 KT)

DD: DEEP DEPRESSION (28-33 KT) CS: CYCLONIC STORM (34-47 KT)

SCS: SEVERE CYCLONIC STORM (48-63KT)

VSCS: VERY SEVERE CYCLONIC STORM (64-89 KT)

ESCS: EXTREMELY SEVERE CYCLONIC STORM (90-119 KT)

Sucs: SUPER CYCLONIC STORM (2 120 KT)

LESS THAN 34 KT

34.47 KT

≥ 48 KT

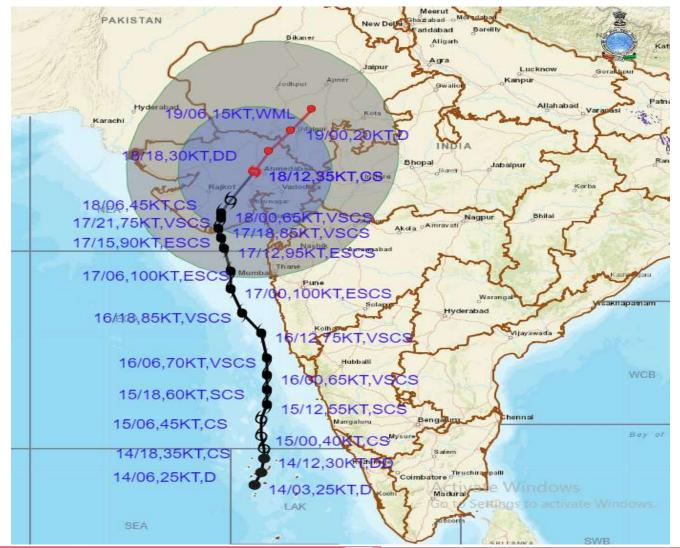
OBSERVED TRACK

FORECAST TRACK

CONE OF UNCERTAINTY



OBSERVED AND FORECAST TRACK ALONGWITH QUADRANT WIND DISTRIBUTION OF CYCLONIC STORM "TAUKTAE" OVER GUJARAT BASED ON 1200 UTC OF 18TH MAY, 2021



DATE/TIME IN UTC IST=UTC + 0530

L: LOW PRESSURE AREA

WML: WELL MARKED LOW PRESSURE AREA

D: DEPRESSION (17-27 KT)

DD: DEEP DEPRESSION (28-33 KT) CS: CYCLONIC STORM (34-47 KT)

SCS: SEVERE CYCLONIC STORM (48.63KT)

VSCS: VERY SEVERE CYCLONIC STORM (64-89 KT)

ESCS: EXTREMELY SEVERE CYCLONIC STORM (90-119 KT)

SuCS: SUPER CYCLONIC STORM (≥ 120 KT)

•	LESS	THAN	34	KT
6	34-47	KT		

≥ 48 KT

OBSERVED TRACK
FORECAST TRACK
CONE OF UNCERTAINTY

AREA OF MAXIMUM SUSTAINED WIND SPEED:

28-33 KT (52-61 KMPH) 34-49 KT (62-91 KMPH)

| 34-49 KT (62-91 KMPH) | 50-63 KT (92-117 KMPH) | ≥64 KT (≥118 KMPH)

IMPACT OVER THE SEA

MSW (knot/kmph)	Impact	Action
28-33 (52-61)	Very rough seas	Total suspension of fishing operations
34-49 (62-91)	High to very high seas	Total suspension of fishing operations
50-63 (92-117)	Very high seas	Total suspension of fishing operations
≥ 64 (≥118)	Phenomenal	Total suspension of fishing operations

HEAVY RAINFALL WARNING FOR GUJARAT STATE TILL 0830 HOURS IST OF 19TH MAY



HEAVY RAINFALL WARNING FOR GUJARAT STATE FROM 0830 HOURS IST OF 18^{TH} TO 0830 HOURS IST OF 19^{TH} MAY

WIND WARNING FOR GUJARAT STATE FOR NEXT 06 HOURS

